City of Medical Lake

124 S. Lefevre Street – City Council Chambers

Planning Commission Meeting January 23, 2025, Minutes

NOTE: This is not a verbatim transcript. Minutes contain only a summary of the discussion. A recording of the meeting is on file and available from City Hall.

1) CALL TO ORDER, PLEDGE OF ALLEGIANCE, AND ROLL CALL

a) Commissioner Hudson called the meeting to order at 5:30 pm, led the Pledge of Allegiance, and conducted roll call. Commissioner Munson was present on Zoom. Commissioner Jorgenson's term expired, and the position has not yet been filled. This was Commissioner Hudson's last meeting as his term expires on January 25, 2025. Legal counsel was present as well.

2) ADDITIONS TO AGENDA

- a) Motion to move item 6b to 6a to allow the Wetlands Presentation to be the first scheduled item made by Commissioner Mayulianos, seconded by Commissioner Mark, carried 4-0.
- b) Motion to approve agenda as amended made by Commissioner Mayulianos, seconded by Commissioner Hudson, carried 4-0.

3) INTERESTED CITIZENS: AUDIENCE REQUESTS AND COMMENTS

Tammy Roberson, resident of Medical Lake – spoke on the city's Comprehensive Plan revision and questions that she has presented to staff. Asked Commissioner Hudson to have staff answer her questions during staff reports.

4) APPROVAL OF MINUTES – December 14, 2024

- a) Correction to Section 5a, "representation" should be changed to "presentation". Motion to approve made by Commissioner Mark, seconded by Commissioner Mayulianos, carried 4-0.
- b) Motion to approve as amended made by Commissioner Mayulianos, seconded by Commissioner Mark, carried 4-0.
- c) Additional correction noted. Section 6d, "Pilchuk" should be corrected to "Pilchuck". Motion to approve made by Commissioner Munson, seconded by Commissioner Mark, carried 4-0.
- d) Motion to approve as amended made by Commissioner Mayulianos, seconded by Commissioner Mark, carried 4-0.

5) **STAFF REPORTS**

- a) Elisa Rodriguez, City Planner spoke on the two open Planning Commission positions and thanked Commissioners Hudson and Jorgenson for their service.
- b) Mr. Weathers provided answers to Ms. Roberson's questions.

6) **SCHEDULED ITEMS**

- a) Wetlands Presentation Tammy Roberson, resident of Medical Lake
 - i) Ms. Roberson gave an educational presentation on wetlands. See attached.
- b) Public Meeting/Workshop regarding Hazard Mitigation Plan Bobbie Jackson with Chloeta gave a presentation. See attached.
 - i) Tammy Roberson, resident of Medical Lake shared concerns and issues with the draft Hazard Mitigation Plan.
- c) Downtown Park Name motion to table both 6c and 6d made by Commissioner Munson, seconded by Commissioner Mayulianos, carried 4-0.

d) Design Standards & Branding – tabled to next meeting. See above.

7) **PUBLIC HEARING** – None

8) COMMISSION MEMBERS' COMMENTS OR CONCERNS

- a) Commissioner Mayulianos asked about bus stop benches, maybe have businesses sponsors for new ones. Mr. Weathers responded that improving the bus stops is a desire but may not be part of the 2025 Capital Improvement Plan. The stops belong to STA and they have a plan for improving them. She offered to ask Boy Scouts and businesses to sponsor a stop but Mr. Weathers asked her to wait because there are specifications that must be met. Discussed the military museum she's been trying to communicate with FAFB on. Asked if the community should be polled to see if they are even interested in renaming Coney Island Park. Mr. Weathers suggested she contact the Parks Advisory Board. Asked about tree planting on Earth Day. Mr. Weathers again suggested getting with the Parks Advisory Board.
- b) Commissioner Hudson signage at Stanley and Hwy 902 blocks view of traffic coming from the left. Mr. Weathers will look into it.
- c) Commissioner Mark initiative signs are still up at Lefevre and Hwy 902 on fencing.

9) INTERESTED CITIZENS: AUDIENCE REQUESTS AND COMMENTS

a) Tammy Roberson, resident of Medical Lake – responded to Mr. Weathers' answers to her earlier questions.

10) CONCLUSION

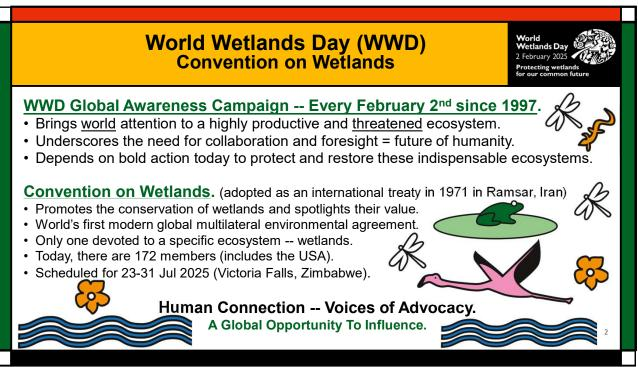
 Motion to conclude at 6:55 pm made by Commissioner Mayulianos, seconded by Commissioner Hudson, carried 4-0.

Roxanne Wright, Administrative Assistant

Roxanne Wright

2/27/25 Date





2025 WWD Key Campaign Objectives.



Focusing Our Combined Efforts -- United in Purpose.

- Protecting the world's wetlands is in our common interest -- it safeguards us all.
- · Highlighting the challenges wetlands face.
- Promoting integration of wetland conservation into broader environmental and development agendas.
- Sharing best practices and innovative approaches to wetland management.




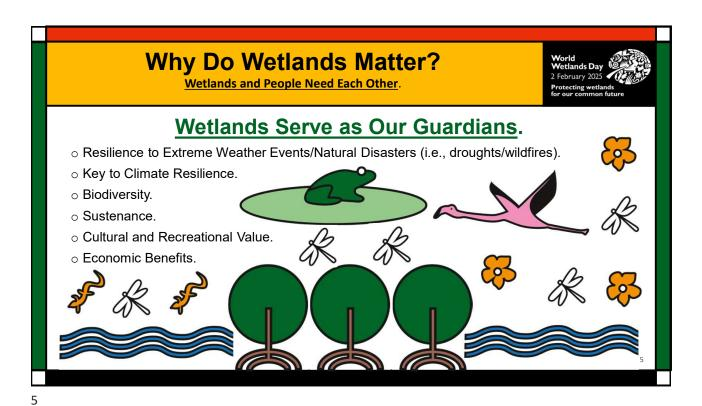
3

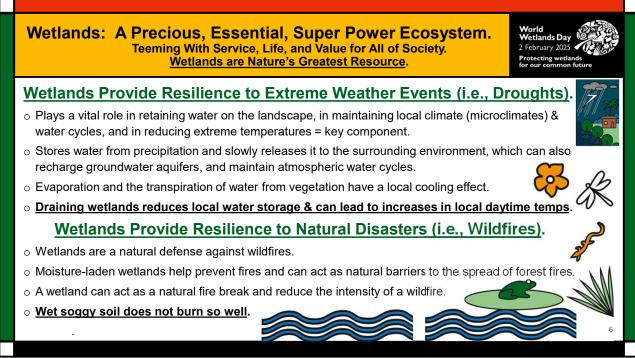
Wetlands - Mighty, Majestic, and Priceless.



"Wherever land meets water, life abounds. Wetlands exist in every corner of this beautiful planet and have often been referred to as the <u>arteries and veins of the Earth</u>. <u>Majestic</u>







Wetlands: A Precious, Essential, Super Power Ecosystem. Teeming With Service, Life, and Value for All of Society. (con't) Wetlands are Nature's Greatest Resource. Biodiversity -- Supporting an Intricate Tapestry of Life. Life on Earth depends on wetlands. Biodiversity helps to ensure safe spaces for wildlife away from human habitats. Migratory birds and other animals depends on wetlands as resting places, feeding areas, or breeding grounds during their journeys. Sustenance -- Providing Freshwater & Food for Eons. Wetlands supply almost all our freshwater. Their silt-rich soil and plants naturally filters & stores water. Wetlands are known as the Earth's kidneys -- crucial for water security. Water (the bloodstream of the biosphere) sustains ecosystems/people -- made available by wetlands.







PURPOSE

City of Medical Lake Local Hazard Mitigation Plan Overview

- FEMA Hazard Mitigation Plan (HMP) is a comprehensive document developed by a local, tribal, or state government to identify potential natural and man-made hazards, assess associated risks, and outline strategies to mitigate those risks.
- It is prepared to comply with the Disaster Mitigation Act of 2000 (DMA 2000) and FEMA regulations.
- The plan is essential for jurisdictions seeking eligibility for certain types of federal disaster assistance and grants.





PLANNING PROCESS

The Hazard Mitigation Plan:

- is a system of prevention and recovery strategies from potential threats and vulnerabilities.
- ensures personnel and assets are protected and able to function quickly in the event of a disaster.
- is created to prioritize and restore critical functions after a disaster.
- enables the city to recover from a variety of disasters.
- outlines all the critical functions of the city.





3

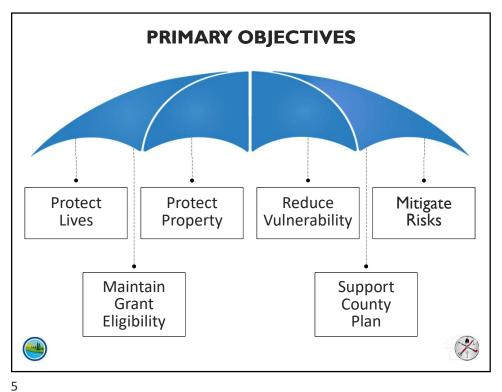
WHAT IS IT?

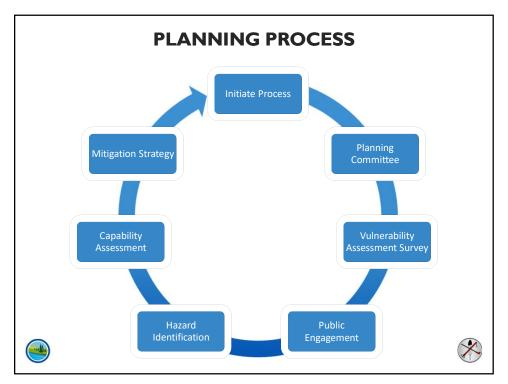


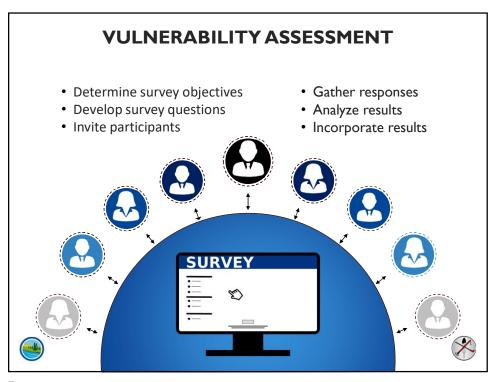
"A Hazard Mitigation Plan (HMP) identifies natural hazards that impact a community, assesses the community's vulnerability to those hazards, and outlines actions the community will take to reduce or eliminate impacts. It serves as a long-term strategy to reduce disaster losses and break the cycle of disaster damage, reconstruction, and repeated damage." — FEMA




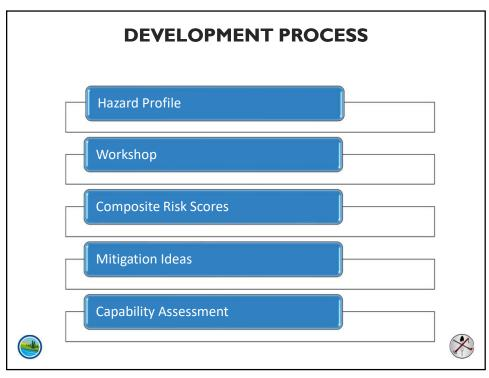






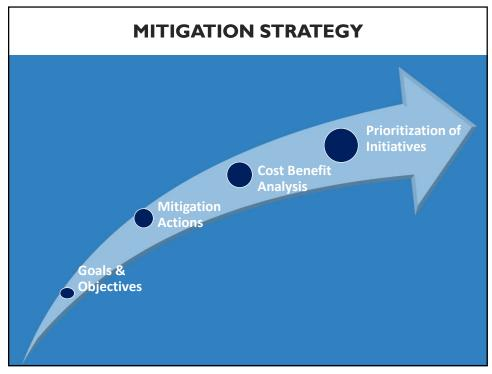






C

CALCULATED PRIORITY RISK INDEX					
Hazard	Probability	Magnitude	WT	Duration	Score
Wildfire (Air Quality)	3	3	4	4	3.5
Drought	4	2	1	4	2.75
Severe Weather	3	2	2	3	2.5
Flooding	2	2	2	4	2.5
Earthquake	1	2	4	2	2.25
Volcanic Activity	1	2	1	4	2
Landslides	1	1	4	1	1.75



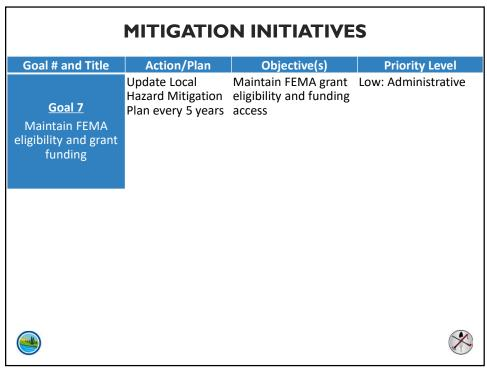
MITIGATION INITIATIVES					
Goal # and Title	Action/Plan	Objective(s)	Priority Level		
Goal 1 Minimize risk and vulnerability	Develop a database for mapping special needs populations	Target support for vulnerable populations during emergencies	High: Vulnerable Populations		
	Implement wildfire defensible space around properties	Minimize loss of life, protect public health	High: Life Safety		
	Floodplain management regulations	Minimize impacts to future development and natural resources	High: Life Safety		
	Seismic retrofitting of critical infrastructure	Protect critical infrastructure from seismic activity	High: Critical Infrastructure		

MITIGATION INITIATIVES					
Goal # and Title	Action/Plan	Objective(s)	Priority Level		
Goal 2 Protect critical infrastructure	Establish redundant communication systems (Radios, Satellite phones)	Ensure uninterrupted communication between emergency personnel	High: Life Safety		
	Harden critical facilities (e.g., fire/police stations)	Ensure continuity of operations for emergency services	High: Critical Infrastructure		
	Enhance redundancy in water and wastewater systems	Increase resilience in water and wastewater infrastructure	High: Critical Infrastructure		
	Emergency response training for ICS and HAZMAT	Increase capacity for disaster response and preparedness	High: Critical Infrastructure		

MITIGATION INITIATIVES					
Goal # and Title	Action/Plan	Objective(s)	Priority Level		
Goal 3 Improve public awareness and education	Community workshops on hazard preparedness	Increase community awareness of disaster preparedness	Medium: Preparedness and Awareness		
	Firewise programs and community education on wildfire risks	Reduce wildfire risks through education and landscape management	Medium: Preparedness and Awareness		
	Public outreach on wildfire, earthquake, and flood preparedness	Enhance public knowledge of hazards and preparedness	Medium: Preparedness and Awareness		
	Develop evacuation and shelter-in-place plans	Provide clear evacuation and sheltering instructions	Medium: Preparedness and Awareness		

MITIGATION INITIATIVES					
Goal # and Title	Action/Plan	Objective(s)	Priority Level		
Goal 4 Increase community capabilities	Emergency Kits and Preparedness Materials	Increase household preparedness with emergency kits	Medium: Vulnerable Populations		
		Provide emergency refuge during large-scale disasters	Medium: Preparedness and Awareness		
	Training and drills (including ICS, HAZMAT)	Improve emergency response and coordination among agencies	Medium: Critical Infrastructure		
	Develop a Continuity of Operations Plan (COOP)	Maintain continuity of essential services during disasters	Medium: Critical Infrastructure		

MITIGATION INITIATIVES					
Goal # and Title	Action/Plan	Objective(s)	Priority Level		
Goal 5	Climate adaptation strategies for flood, fire, and drought planning	Incorporate climate adaptation into land use planning	Medium: Preparedness and Awareness		
Adapt to climate change hazards	Protect groundwater from climate change and drought impacts	Safeguard water resources against long-term climate impacts	Medium: Preparedness and Awareness		
Goal 6 Reduce fire severity and wildfire risks	Create fire- adaptive communities through education and prevention	Reduce fire risks and protect properties	Low: Administrative		



NEXT STEPS

- Public and stakeholder comment period
 18 February 2025
- City Council Meeting 4 February 2025
- Integrate input
- Identify additional mitigation opportunities
- Update the plan
- Gain State, FEMA approval





